









INDEX

About Ceres Mall

Fast facts

Macro Map

Secondary Catchment

Micro Map

Site Location & orientation

Mall Map / Layout

Artist Impressions / Proposed Look & Feel





ABOUT CERES MALL

New Africa Developments will be developing a brand-new, upmarket, Regional Shopping Centre alongside the bustling Voortrekker Road in the heart of Ceres, Western Cape, consisting of approximately 22 000m² in retail space.

Strategically positioned in Ceres, Ceres Mall will serve as the ultimate shopping destination for local residents, surrounding areas as well as tourists passing through. Its prime location ensures easy accessibility, drawing in shoppers from primary and secondary catchment areas. Whether you are a resident of Ceres itself or neighbouring communities, the mall will cater to your shopping needs with unapparelled convenience.

Anchored by retail giants Checkers and Shoprite, Ceres Mall will furthermore boast an impressive array of desirable lifestyle brands including fashion, health & beauty, services, banking facilities, exciting restaurants and much more!

The objective is to provide striking architectural designs, an inviting ambience, lush landscaping, spacious interiors, airconditioned environment, safe and secure on-grade parking, creating an atmosphere of sophistication and comfort. Ceres Mall will stand as a beacon of modernity and convenience and promises to redefine the shopping experience to residents and visitors alike.

FAST FACTS

Address: Cnr. Voortrekker Str & Eselfontein Rd, Ceres

GPS Cooringtes: S 33° 21′ 50.5″ E 19° 19′ 26.2″

Centre Classification: Regional Shopping Centre

Estimated Opening Date: MARCH 2026



FREE WI-FI



PUBLIC TRANSPORT DROP-OFF FACILITY



INTERACTIVE ENTERTAINMENT & KIDS PLAY AREA



AMPLE FREE PARKING



AIR-CONDITIONED EXPERIENCE



SAFE & SECURE

GLA ±22 000m²

ANCHOR TENANTS

Checkers



LEASING ENQUIRIES

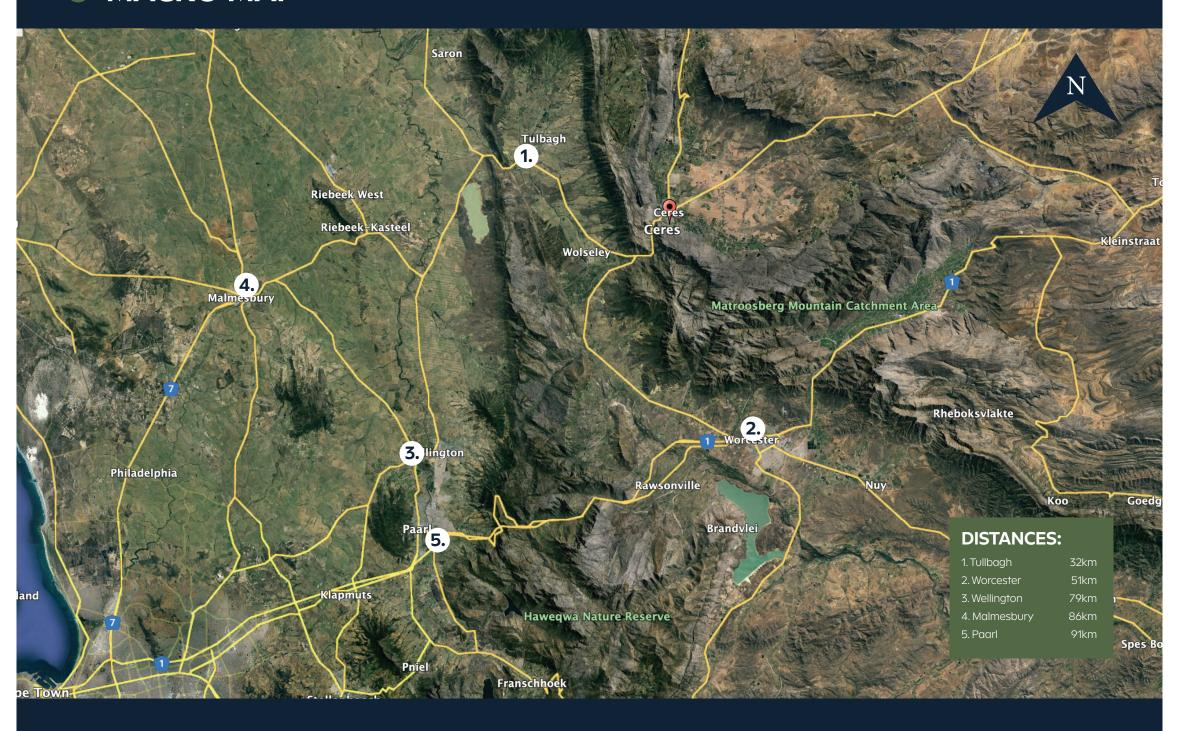
CHARL SCOTT

E: charl@nad.bz | T: 012 662 3411 | C: 082 619 0245

CHERENE VAN DER MERWE

E: cherene@nad.bz | T: 012 662 3411 | C: 082 575 9593

MACRO MAP



CATCHMENT AREA



MICRO MAP



FUTURE RESIDENTIAL DEVELOPMENTS



150 NEW residential units recently completed and occupied

600 ADDITIONAL erven approved and planned for construction



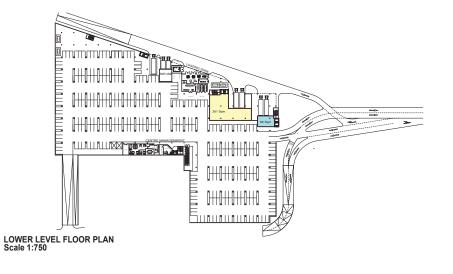
1134 ERVEN SET OUT for further future residential development

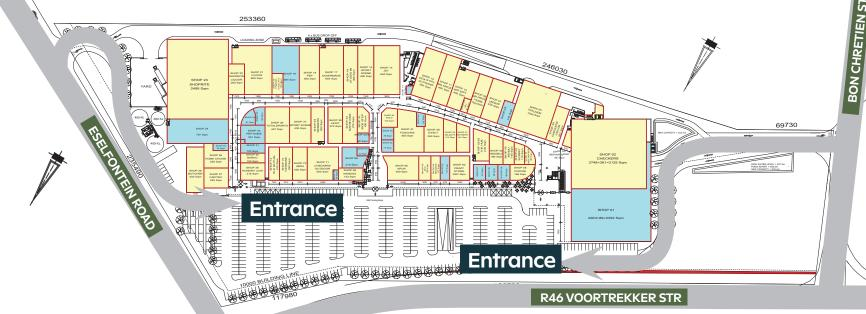
SITE LOCATION & ORIENTATION



MALL MAP & LAYOUT







GROUND FLOOR PLAN Scale 1:750

PROPOSED LOOK & FEEL









PROPOSED LOOK & FEEL







